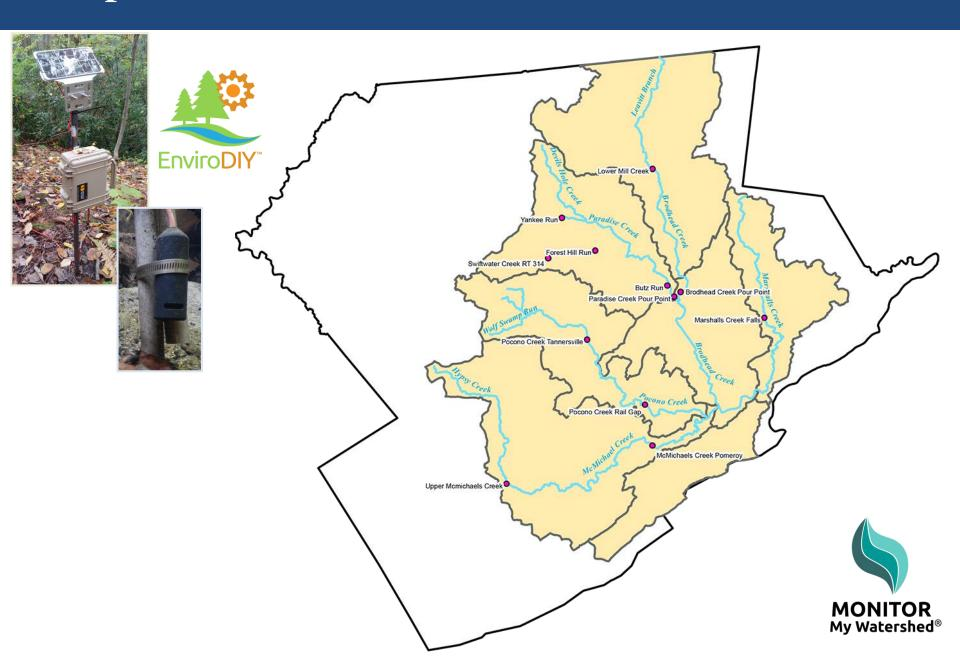
Summer water temperature for 13 continuous monitoring locations in the Brodhead Watershed

Prepared by David Bressler (Stroud Water Research Center) for (Brodhead Watershed Association)
Support from John Jackson (Stroud Water Research Center) and Keith Fritschie



Map of twelve EnviroDIY stations



Average Summer Water Temperature (60-day, July-Aug) – Coarse Trout Thresholds

 Red >21 C°(70 F°) = Non-Sustaining



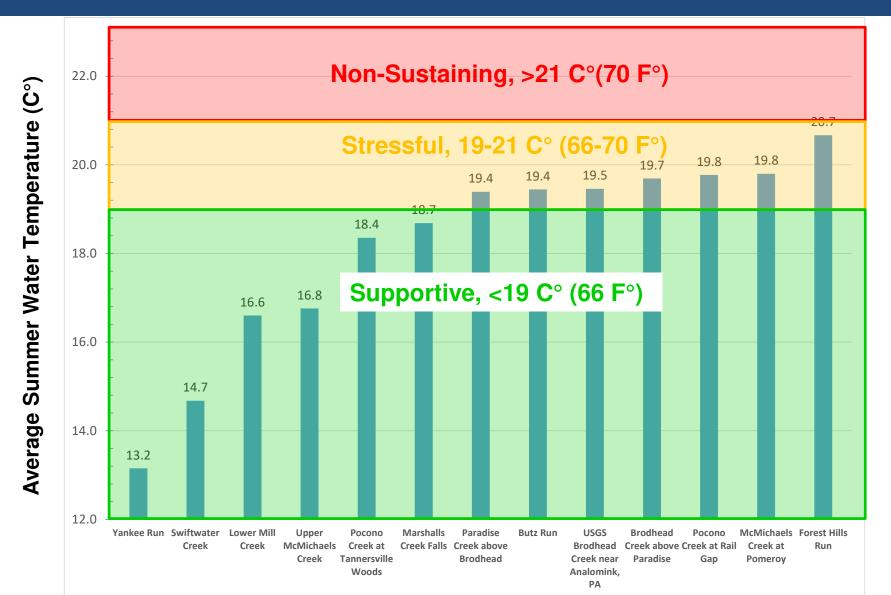
- Yellow 19-21 C° (66-70 F°)
 - = Stressful



Green <19 C° (66 F°) =Supportive



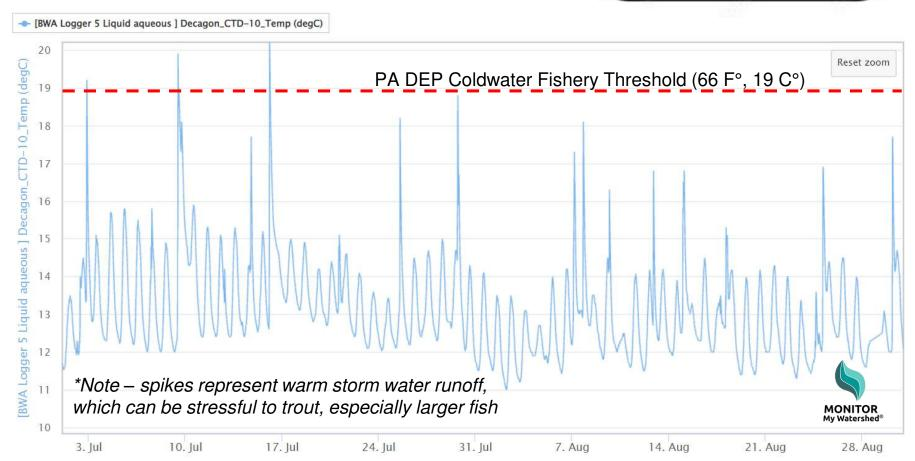
Average Summer Water Temperature for 13 locations in Brodhead watershed (Year 2023)



Yankee Run (BWA Logger 5)

Average Summer Water Temperature = 13.2 C°

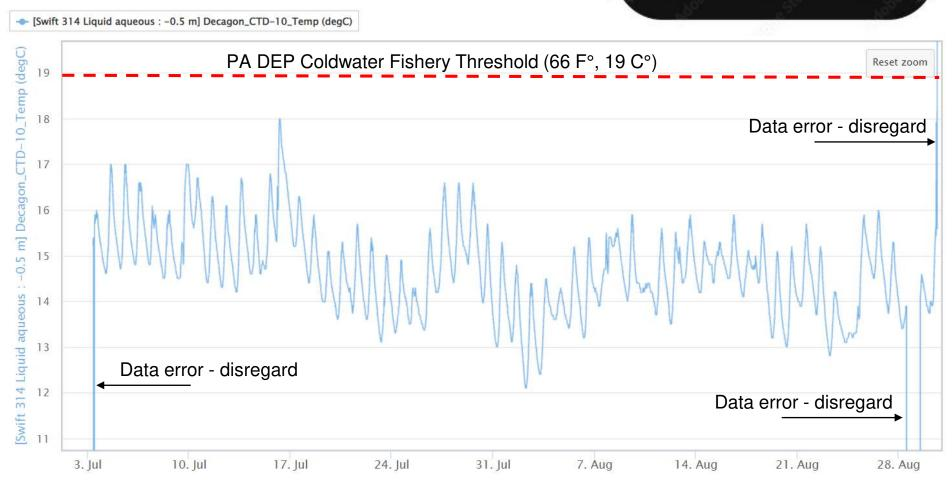




Swiftwater Creek (Swift 314)

Average Summer Water Temperature = 14.7 C°

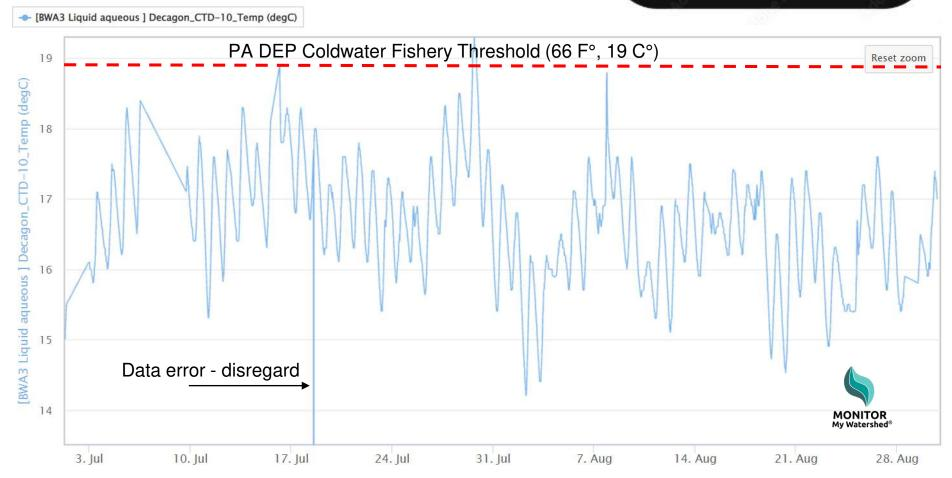




Lower Mill Creek (BWA3)

Average Summer Water Temperature = 16.6 C°

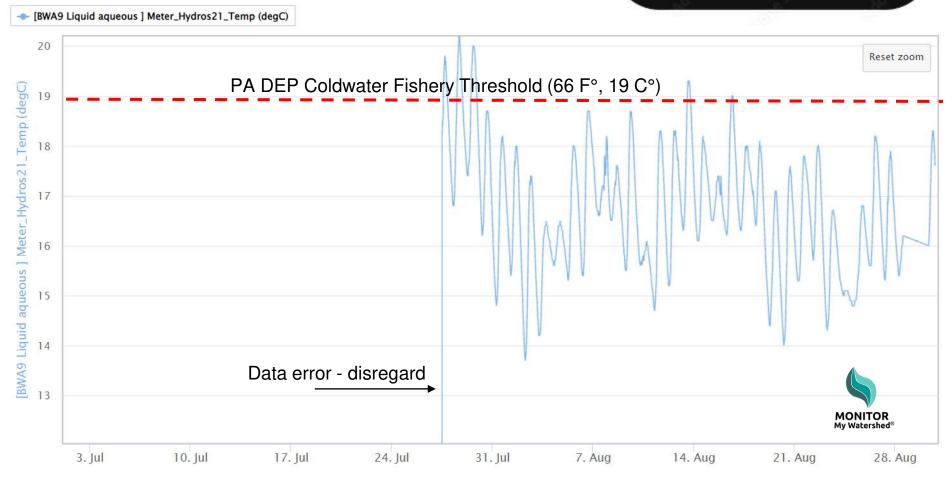




Upper McMichaels Creek (BWA9)

Average Summer Water Temperature = 16.8 C°

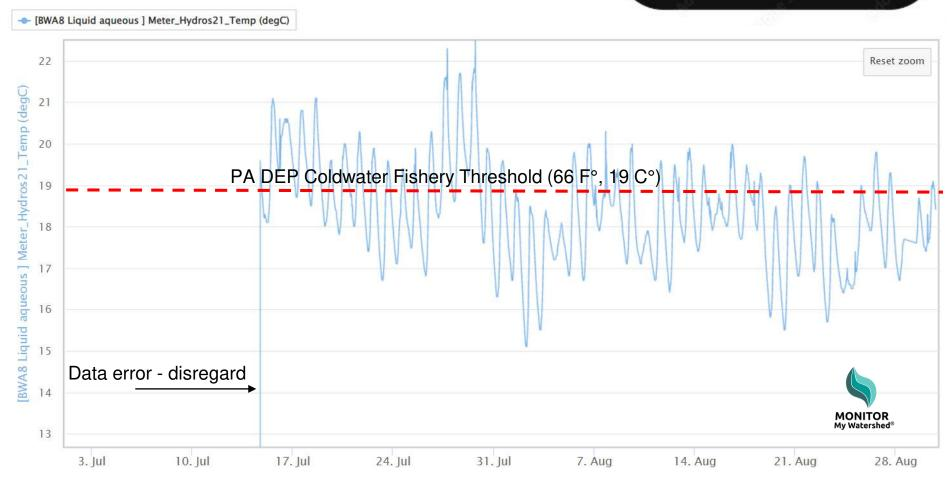




Pocono Creek at Tannersville Woods (BWA8)

Average Summer Water Temperature = 18.4 C°

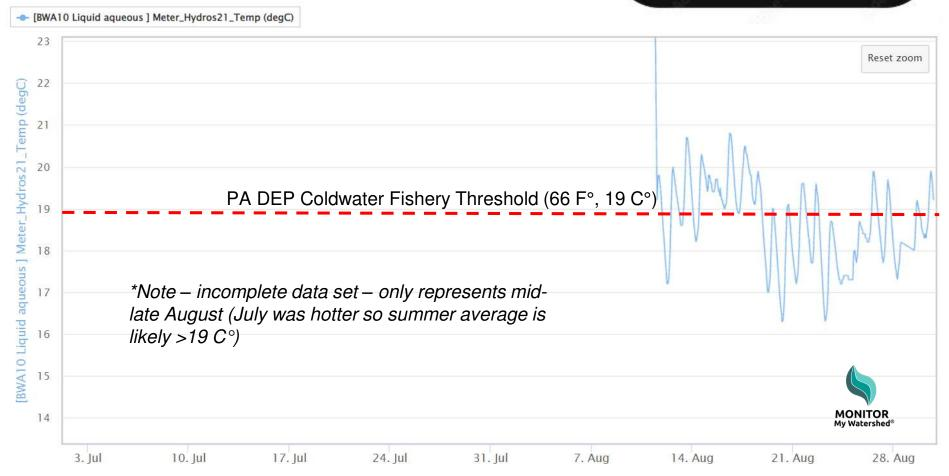




Marshalls Creek Falls (BWA10)

*Average Summer Water Temperature = 18.7 C°

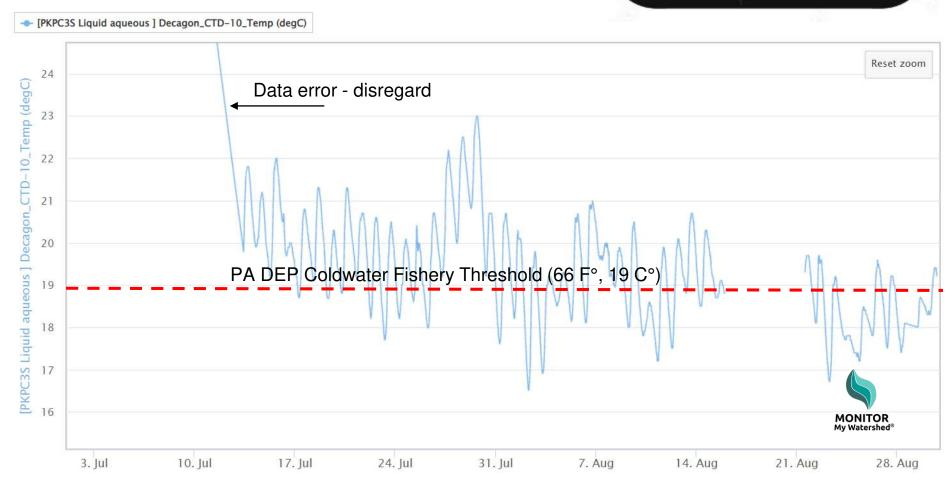




Paradise Creek above Brodhead (PKPC3S)

Average Summer Water Temperature = 19.4 C°

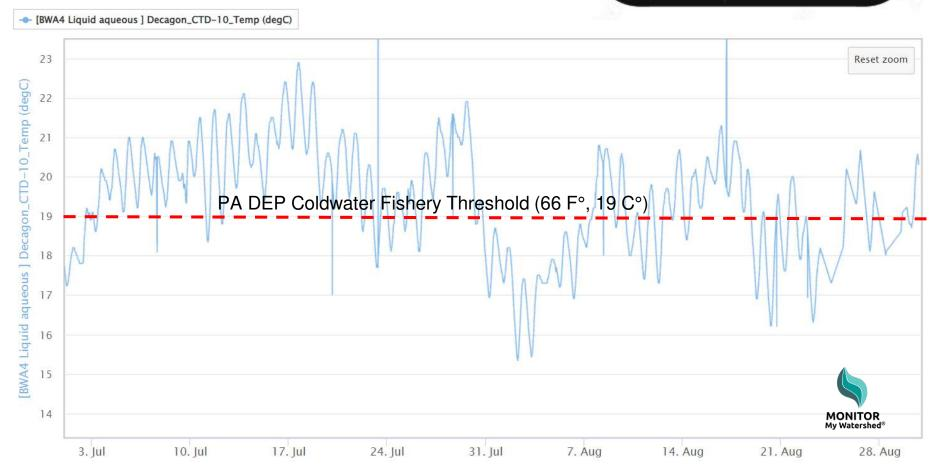




Butz Run (BWA4)

Average Summer Water Temperature = 19.4 C°

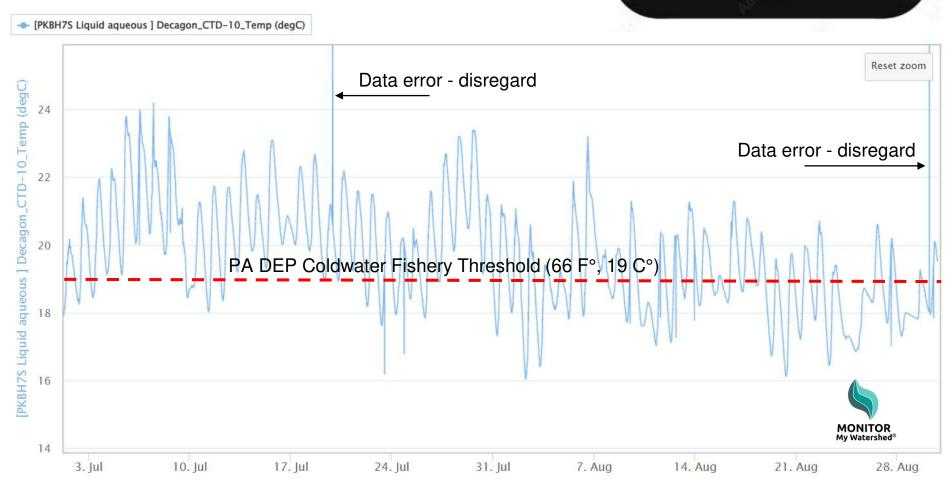




Brodhead Creek above Paradise (PKBH7S)

Average Summer Water Temperature = 19.7 C°

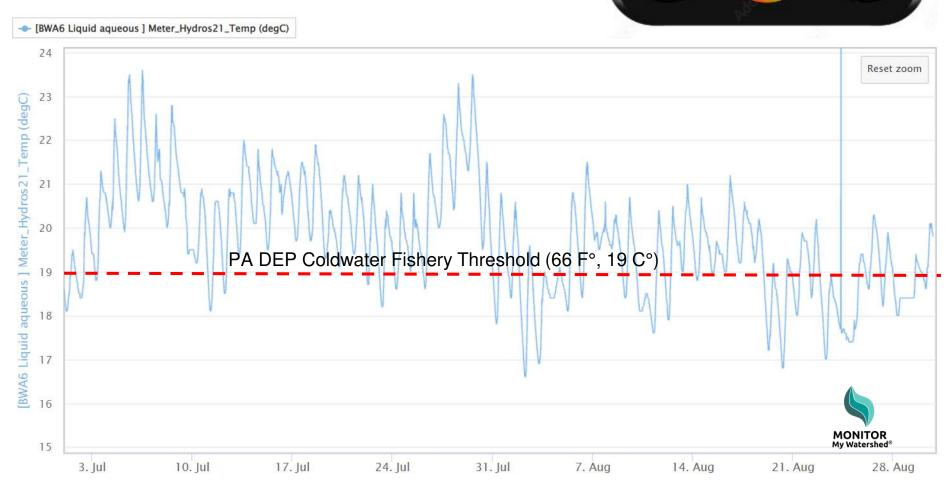




Pocono Creek at Rail Gap (BWA6)

Average Summer Water Temperature = 19.8 C°

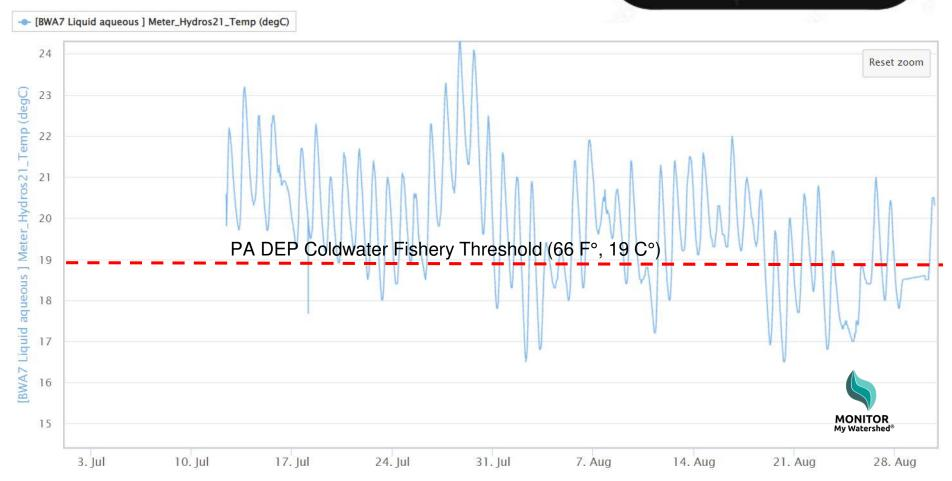




McMichaels Creek on Pomeroy (BWA7)

Average Summer Water Temperature = 19.8 C°





Forest Hills Run (BWA1)

Average Summer Water Temperature = 20.7 C°



